

Refer to online or electronic mapping where layers overlap or labels obstruct the data on the map.

MAP INFORMATION

Based on or contains data sourced from the State Government which gives no warranty in relation to the data (including accuracy, reliability, completeness or suitability) and accepts no liability (including without limitation, liability in negligence) for any loss, damage or costs (including consequential damage) relating to any use of the data.

© Copyright Lockyer Valley Regional Council 2023

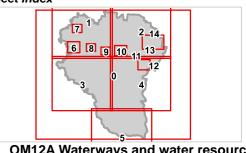
DATA SOURCES

Cadastral data weekly - whole of State Queensland, Rail network - Queensland, Baseline roads and tracks - Queensland: © State of Queensland (Department of Resources) 2023. Watercourse identification map - springs - Queensland, High ecological significance wetlands - Queensland, High ecological value waters - Queensland, Regulated vegetation defined watercourse - Queensland: © State of Queensland (Department of Environment an Science) 2023.

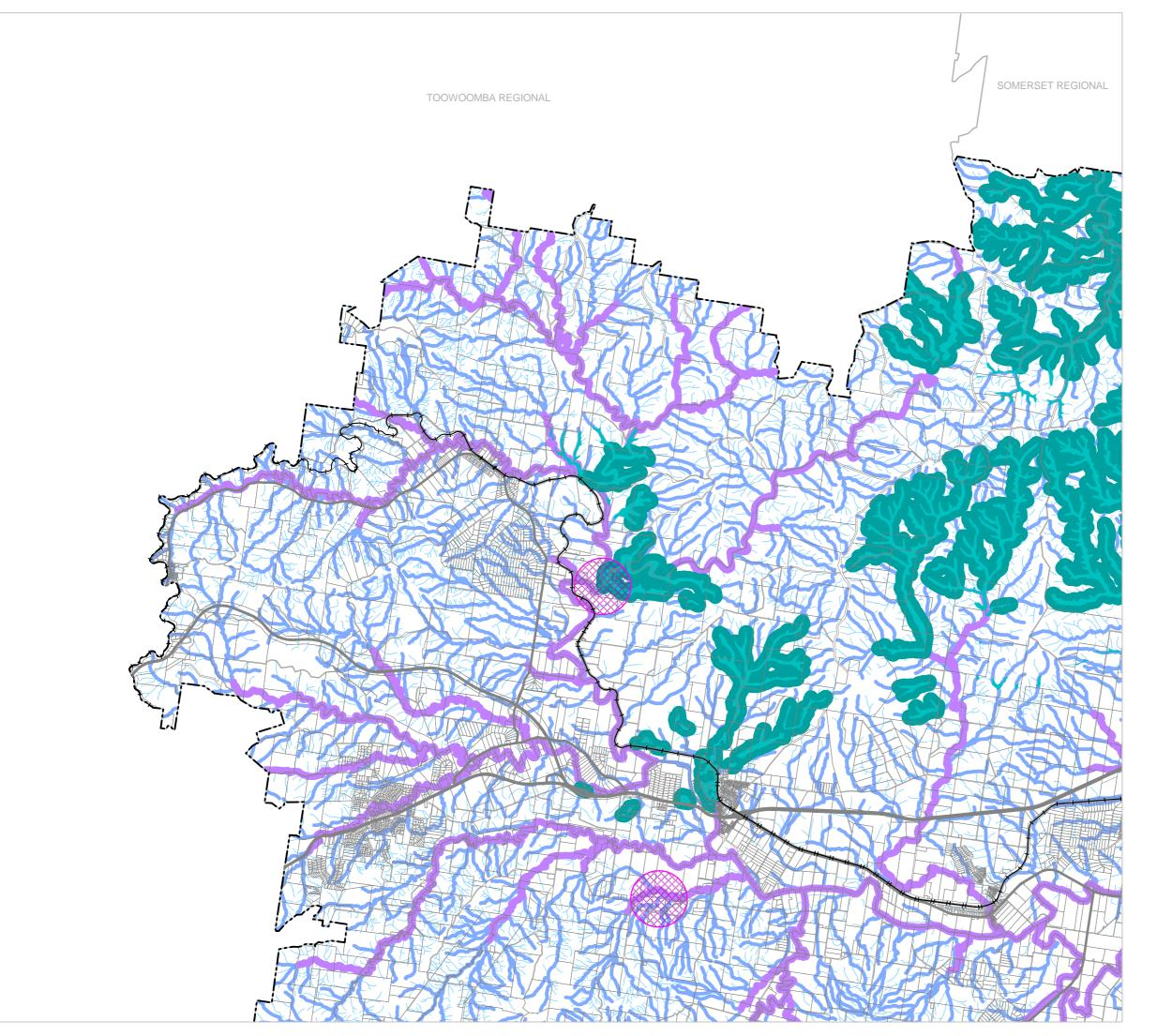
Gazettal Date: 00/00/0000



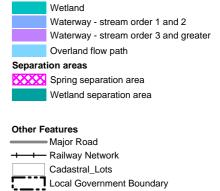
Sheet Index



OM12A Waterways and water resource catchment overlay Index - 00







Water quality ecosystems

NOTE

Refer to online or electronic mapping where layers overlap or labels obstruct the data on the map.

MAP INFORMATION

Based on or contains data sourced from the State Government which gives no warranty in relation to the data (including accuracy, reliability, completeness or suitability) and accepts no liability (including without limitation, liability in negligence) for any loss, damage or costs (including consequential damage) relating to any use of the data.

© Copyright Lockyer Valley Regional Council 2023

DATA SOURCES

Cadastral data weekly - whole of State Queensland, Rail network - Queensland, Baseline roads and tracks - Queensland: © State of Queensland (Department of Resources) 2023. Watercourse identification map - springs - Queensland, High ecological significance wetlands - Queensland, High ecological value waters - Queensland, Regulated vegetation defined watercourse - Queensland: © State of Queensland (Department of Environment and Science) 2023.

Gazettal Date: 00/00/0000

Geocentric Datum of Australia (GDA2020 / MGA zone 56)

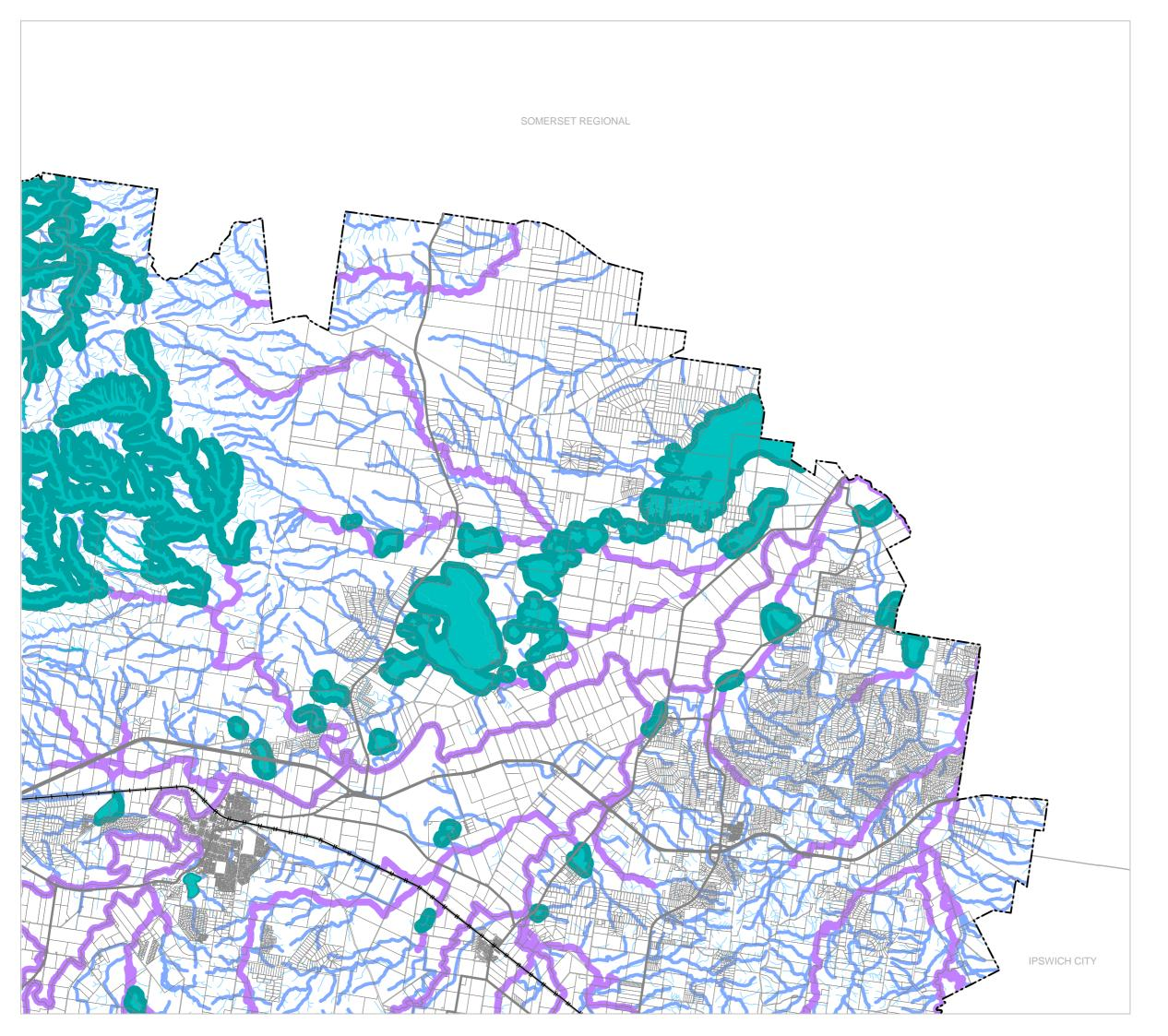
Date:19/6/2023 Approx Scale @ A3: 1:100,000



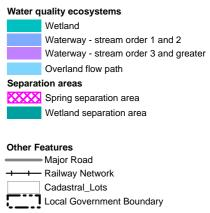
Sheet Index

6 8 9 10 .

OM12A Waterways and water resource catchment overlay LGA north-west - 01







NOTE

Refer to online or electronic mapping where layers overlap or labels obstruct the data on the map.

MAP INFORMATION

Based on or contains data sourced from the State Government which gives no warranty in relation to the data (including accuracy, reliability, completeness or suitability) and accepts no liability (including without limitation, liability in negligence) for any loss, damage or costs (including consequential damage) relating to any use of the data.

© Copyright Lockyer Valley Regional Council 2023

DATA SOURCES

Cadastral data weekly - whole of State Queensland, Rail network - Queensland, Baseline roads and tracks - Queensland: © State of Queensland (Department of Resources) 2023. Watercourse identification map - springs - Queensland, High ecological significance wetlands - Queensland, High ecological value waters - Queensland, Regulated vegetation defined watercourse - Queensland: © State of Queensland (Department of Environment and Science) 2023.

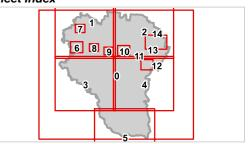
Gazettal Date: 00/00/0000

Geocentric Datum of Australia (GDA2020 / MGA zone 56)

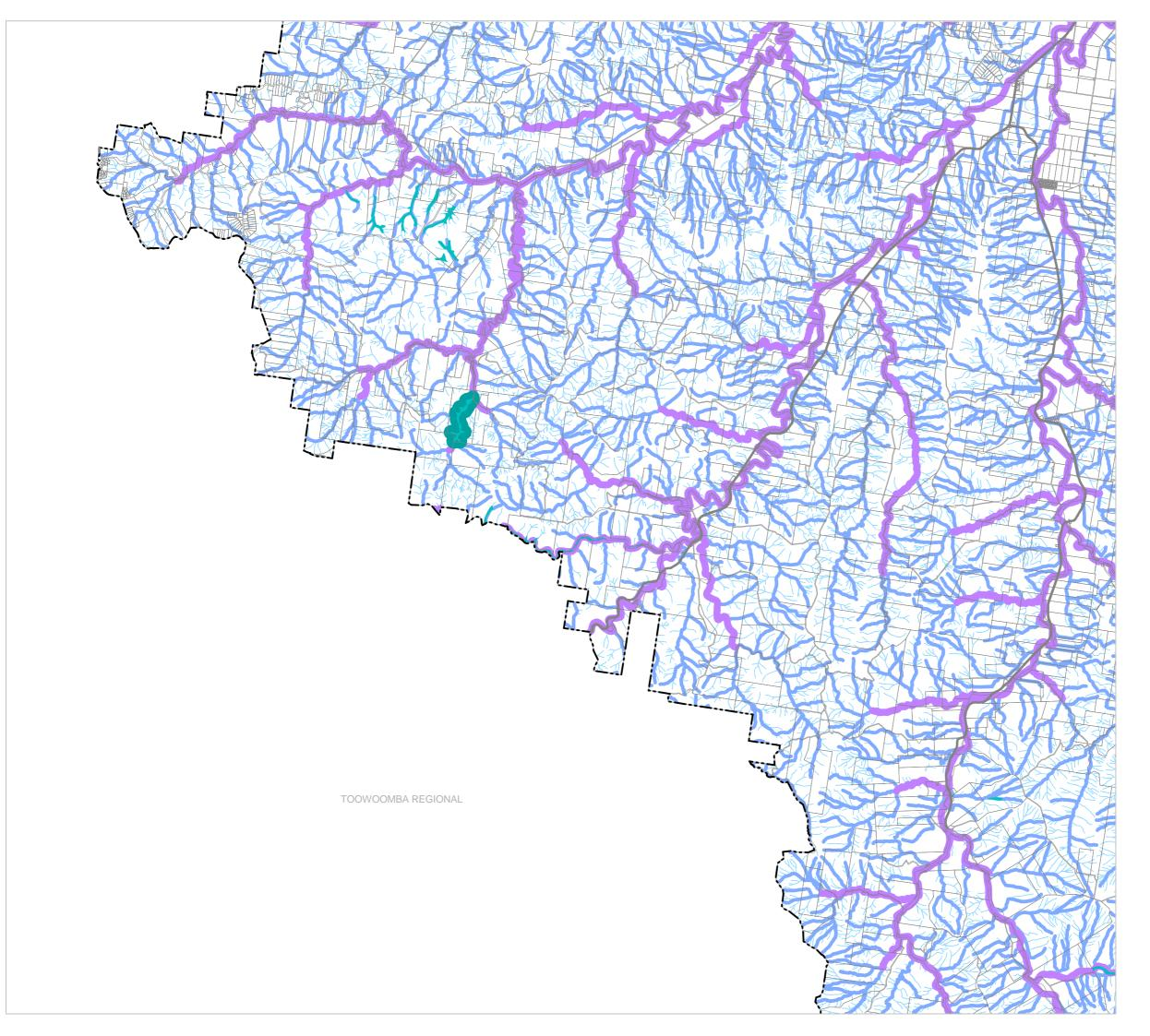




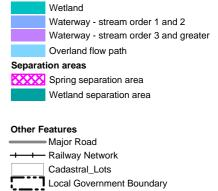
Sheet Index



OM12A Waterways and water resource catchment overlay LGA north-east - 02







Water quality ecosystems

NOTE

Refer to online or electronic mapping where layers overlap or labels obstruct the data on the map.

MAP INFORMATION

Based on or contains data sourced from the State Government which gives no warranty in relation to the data (including accuracy, reliability, completeness or suitability) and accepts no liability (including without limitation, liability in negligence) for any loss, damage or costs (including consequential damage) relating to any use of the data.

© Copyright Lockyer Valley Regional Council 2023

DATA SOURCES

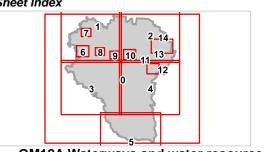
Cadastral data weekly - whole of State Queensland, Rail network - Queensland, Baseline roads and tracks - Queensland: © State of Queensland (Department of Resources) 2023. Watercourse identification map - springs - Queensland, High ecological significance wetlands - Queensland, High ecological value waters - Queensland, Regulated vegetation defined watercourse - Queensland: © State of Queensland (Department of Environment and Science) 2023.

Gazettal Date: 00/00/0000

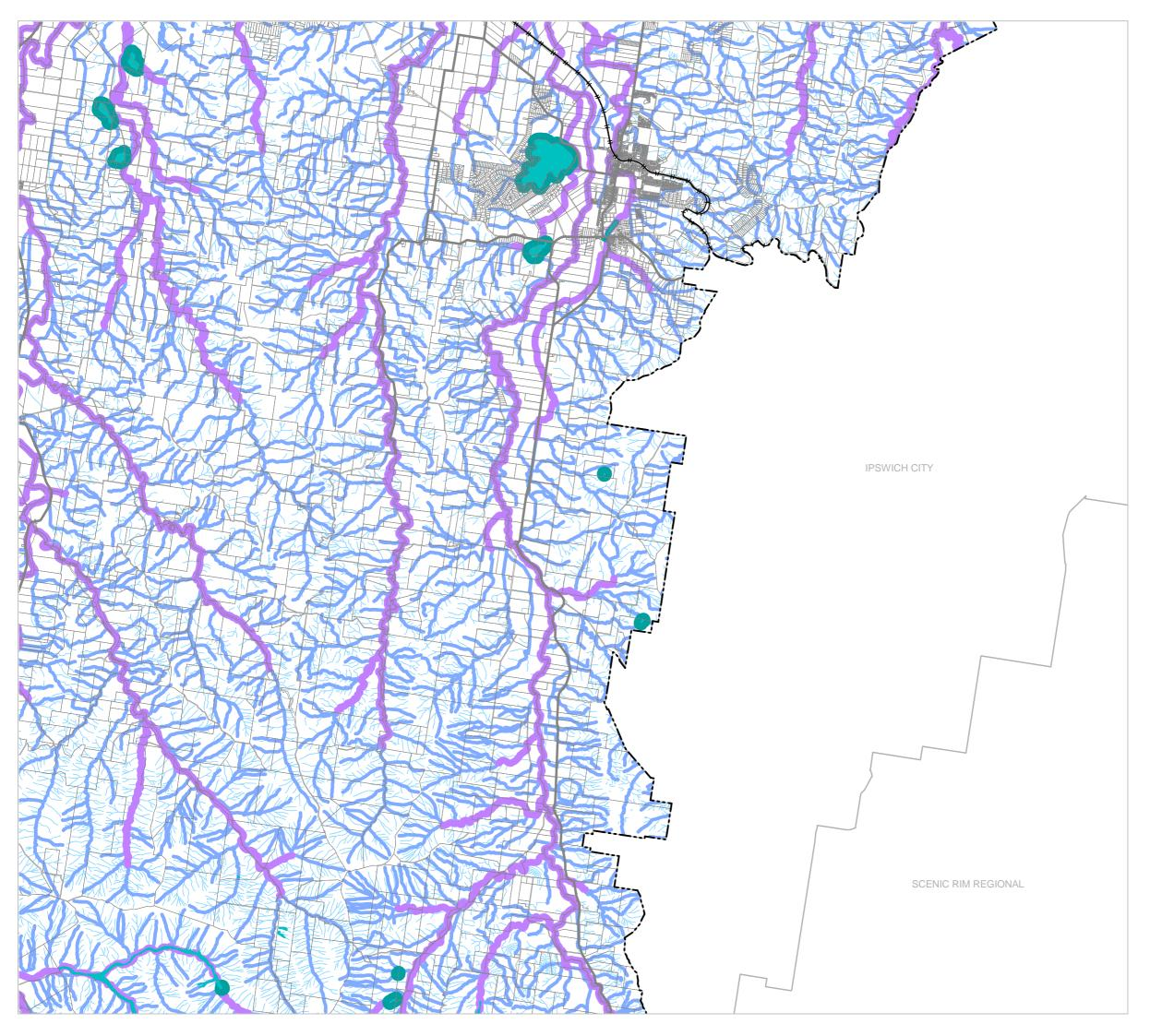
Geocentric Datum of Australia (GDA2020 / MGA zone 56)



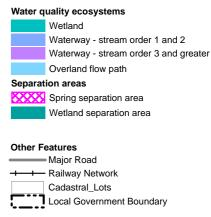
kilometres Sheet Index



OM12A Waterways and water resource catchment overlay LGA south-west - 03







REGIONAL COUNCIL

NOTE

Refer to online or electronic mapping where layers overlap or labels obstruct the data on the map.

MAP INFORMATION

Based on or contains data sourced from the State Government which gives no warranty in relation to the data (including accuracy, reliability, completeness or suitability) and accepts no liability (including without limitation, liability in negligence) for any loss, damage or costs (including consequential damage) relating to any use of the data.

© Copyright Lockyer Valley Regional Council 2023

DATA SOURCES

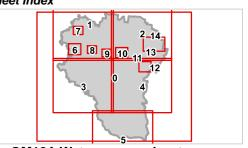
Cadastral data weekly - whole of State Queensland, Rail network - Queensland, Baseline roads and tracks - Queensland: © State of Queensland (Department of Resources) 2023. Watercourse identification map - springs - Queensland, High ecological significance wetlands - Queensland, High ecological value waters - Queensland, Regulated vegetation defined watercourse - Queensland: © State of Queensland (Department of Environment and Science) 2023.

Gazettal Date: 00/00/0000

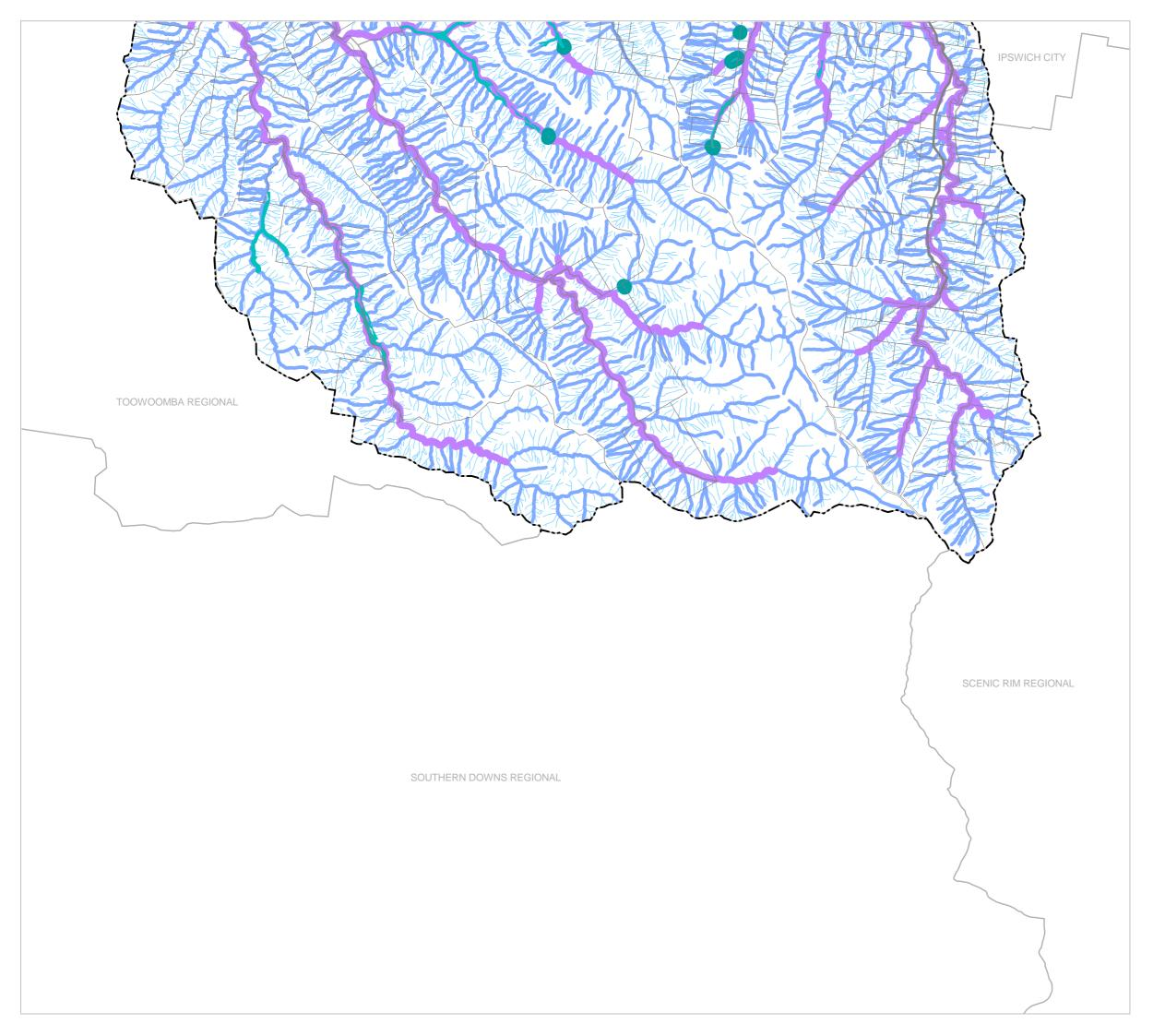
Geocentric Datum of Australia (GDA2020 / MGA zone 56)



Sheet Index



OM12A Waterways and water resource catchment overlay LGA south-east - 04







REGIONAL COUNCIL

NOTE

Refer to online or electronic mapping where layers overlap or labels obstruct the data on the map.

MAP INFORMATION

Based on or contains data sourced from the State Government which gives no warranty in relation to the data (including accuracy, reliability, completeness or suitability) and accepts no liability (including without limitation, liability in negligence) for any loss, damage or costs (including consequential damage) relating to any use of the data.

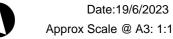
© Copyright Lockyer Valley Regional Council 2023

DATA SOURCES

Cadastral data weekly - whole of State Queensland, Rail network - Queensland, Baseline roads and tracks - Queensland: © State of Queensland (Department of Resources) 2023. Watercourse identification map - springs - Queensland, High ecological significance wetlands - Queensland, High ecological value waters - Queensland, Regulated vegetation defined watercourse - Queensland: © State of Queensland (Department of Environment and Science) 2023.

Gazettal Date: 00/00/0000

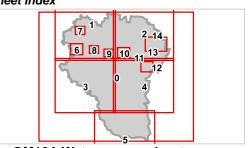
Geocentric Datum of Australia (GDA2020 / MGA zone 56)



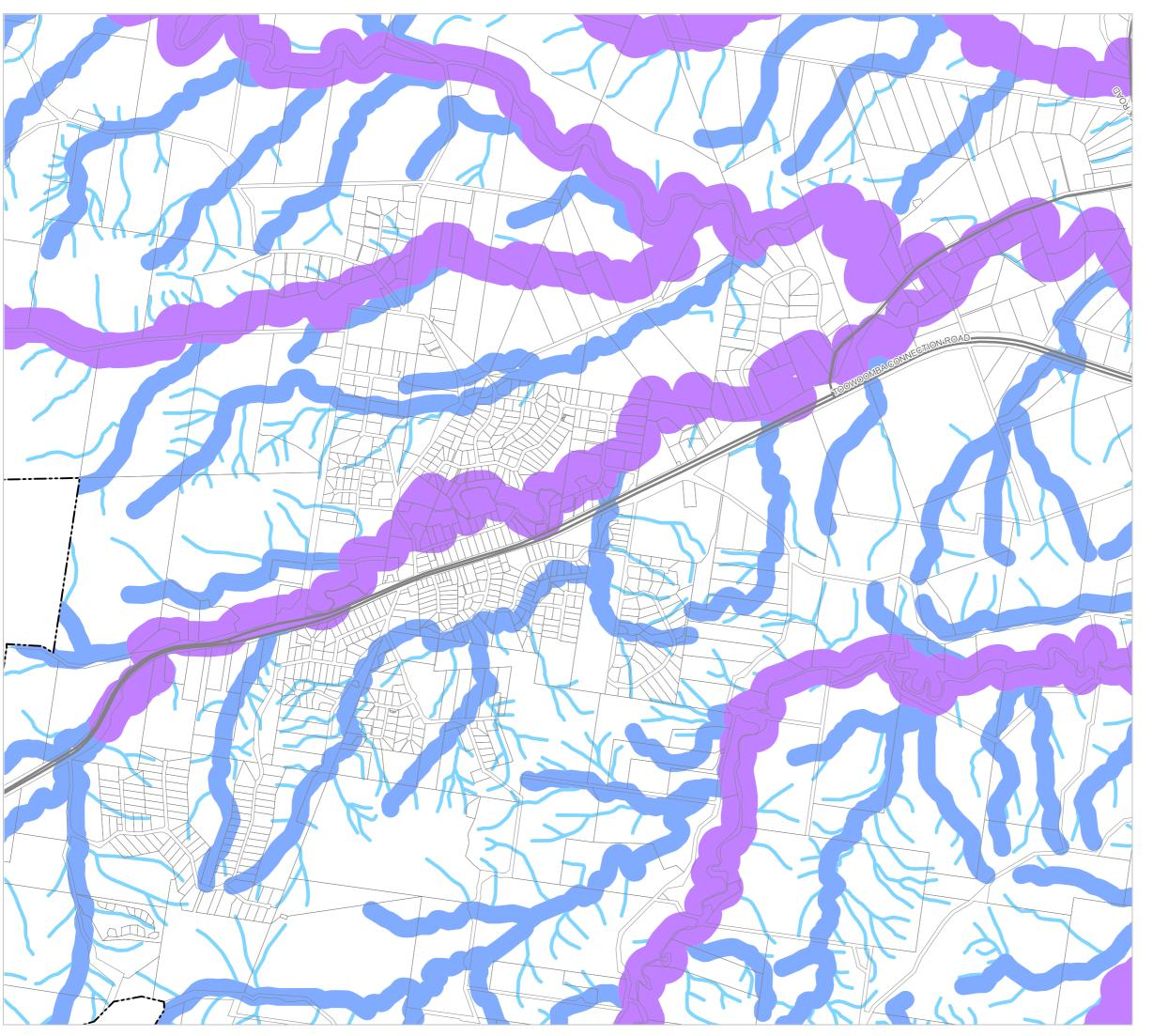
Approx Scale @ A3: 1:100,000



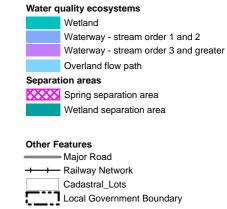
Sheet Index



OM12A Waterways and water resource catchment overlay LGA south - 05







NOTE

Refer to online or electronic mapping where layers overlap or labels obstruct the data on the map.

MAP INFORMATION

Based on or contains data sourced from the State Government which gives no warranty in relation to the data (including accuracy, reliability, completeness or suitability) and accepts no liability (including without limitation, liability in negligence) for any loss, damage or costs (including consequential damage) relating to any use of the data.

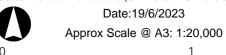
© Copyright Lockyer Valley Regional Council 2023

DATA SOURCES

Cadastral data weekly - whole of State Queensland, Rail network - Queensland, Baseline roads and tracks - Queensland: © State of Queensland (Department of Resources) 2023. Watercourse identification map - springs - Queensland, High ecological significance wetlands - Queensland, High ecological value waters - Queensland, Regulated vegetation defined watercourse - Queensland: © State of Queensland (Department of Environment and Science) 2023.

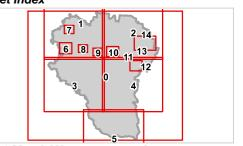
Gazettal Date: 00/00/0000

Geocentric Datum of Australia (GDA2020 / MGA zone 56)

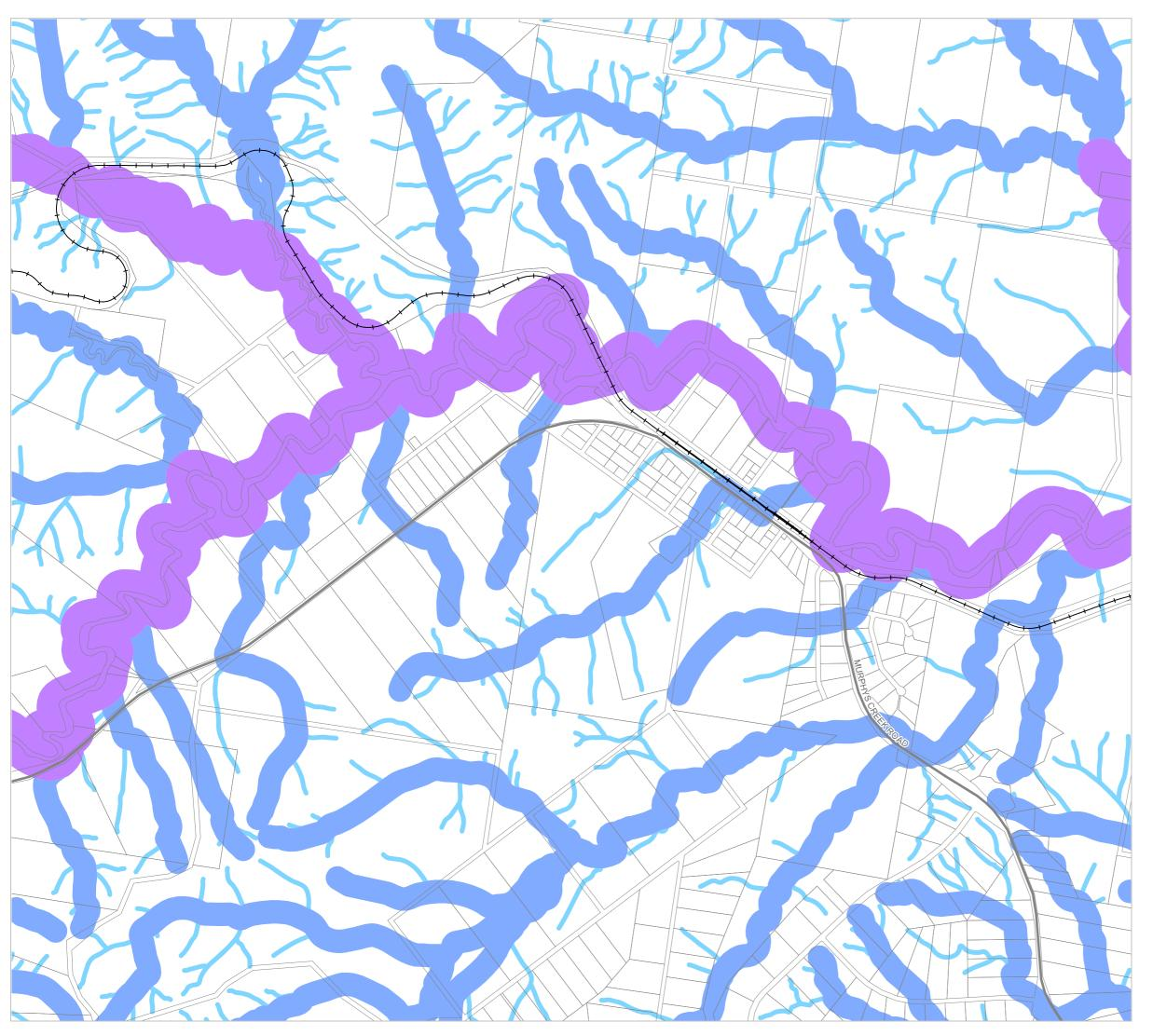




Sheet Index



OM12A Waterways and water resource catchment overlay Withcott - 06

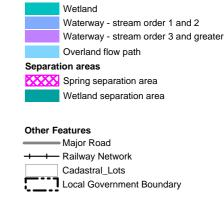




REGIONAL COUNCIL

Water quality ecosystems

OM12A Waterways and water resource catchment - Ecosystems overlay map



NOTE

Refer to online or electronic mapping where layers overlap or labels obstruct the data on the map.

MAP INFORMATION

Based on or contains data sourced from the State Government which gives no warranty in relation to the data (including accuracy, reliability, completeness or suitability) and accepts no liability (including without limitation, liability in negligence) for any loss, damage or costs (including consequential damage) relating to any use of the data.

© Copyright Lockyer Valley Regional Council 2023

DATA SOURCES

Cadastral data weekly - whole of State Queensland, Rail network - Queensland, Baseline roads and tracks - Queensland: © State of Queensland (Department of Resources) 2023. Watercourse identification map - springs - Queensland, High ecological significance wetlands - Queensland, High ecological value waters - Queensland, Regulated vegetation defined watercourse - Queensland: © State of Queensland (Department of Environment and Science) 2023.

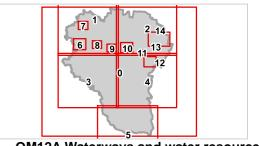
Gazettal Date: 00/00/0000

Geocentric Datum of Australia (GDA2020 / MGA zone 56)

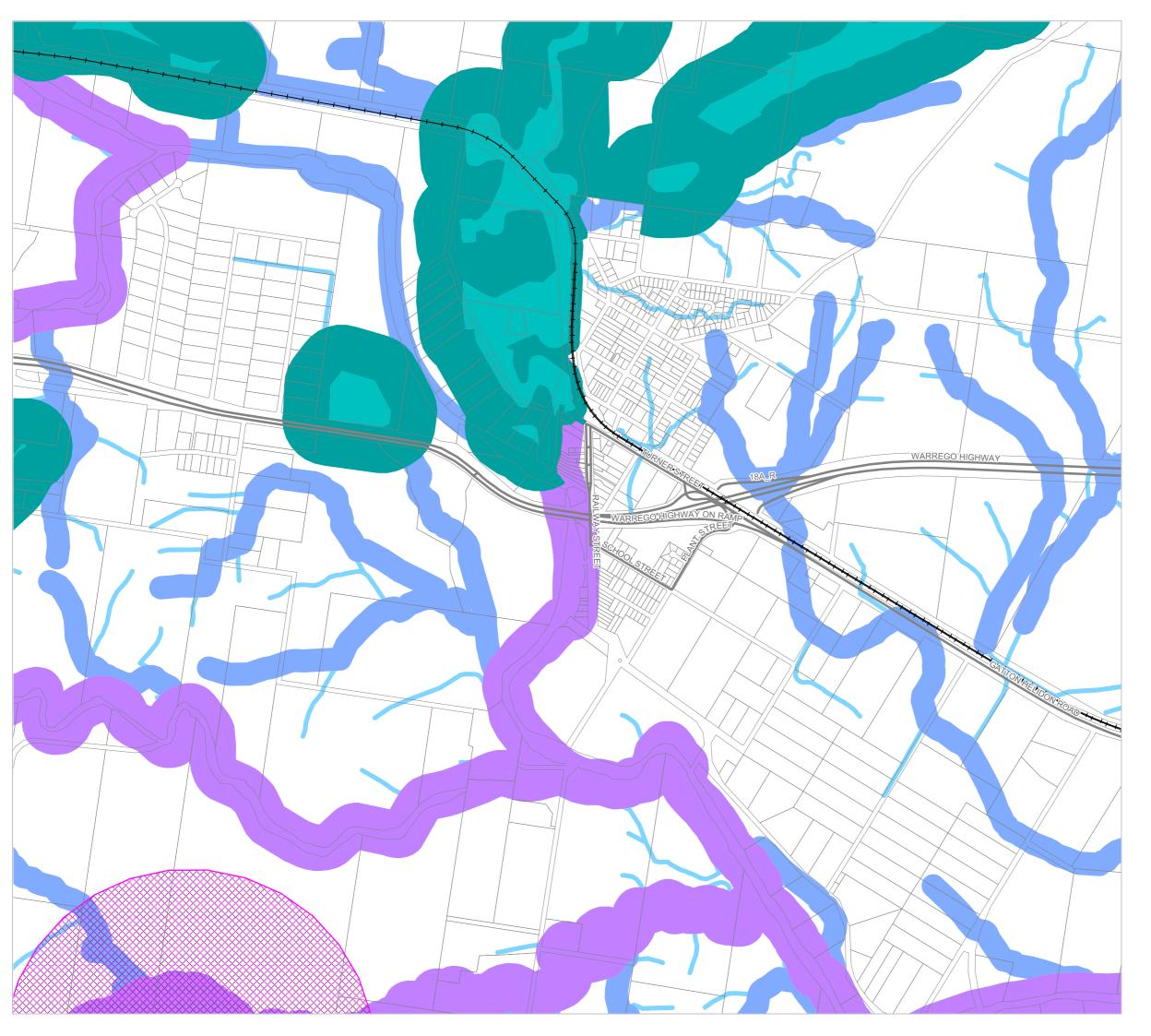
Date:19/6/2023 Approx Scale @ A3: 1:15,000

0.5

Sheet Index



OM12A Waterways and water resource catchment overlay Murphys Creek - 07





Wetland Waterway - stream order 1 and 2 Waterway - stream order 3 and greater Overland flow path Separation areas Spring separation area Wetland separation area Other Features Major Road + Railway Network Cadastral_Lots Local Government Boundary

Water quality ecosystems

NOTE

Refer to online or electronic mapping where layers overlap or labels obstruct the data on the map.

MAP INFORMATION

Based on or contains data sourced from the State Government which gives no warranty in relation to the data (including accuracy, reliability, completeness or suitability) and accepts no liability (including without limitation, liability in negligence) for any loss, damage or costs (including consequential damage) relating to any use of the data.


© Copyright Lockyer Valley Regional Council 2023

DATA SOURCES

Cadastral data weekly - whole of State Queensland, Rail network - Queensland, Baseline roads and tracks - Queensland: © State of Queensland (Department of Resources) 2023. Watercourse identification map - springs - Queensland, High ecological significance wetlands - Queensland, High ecological value waters - Queensland, Regulated vegetation defined watercourse - Queensland: © State of Queensland (Department of Environment and Science) 2023.

Gazettal Date: 00/00/0000

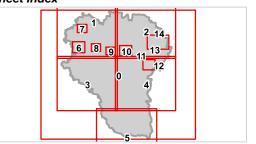
Geocentric Datum of Australia (GDA2020 / MGA zone 56)



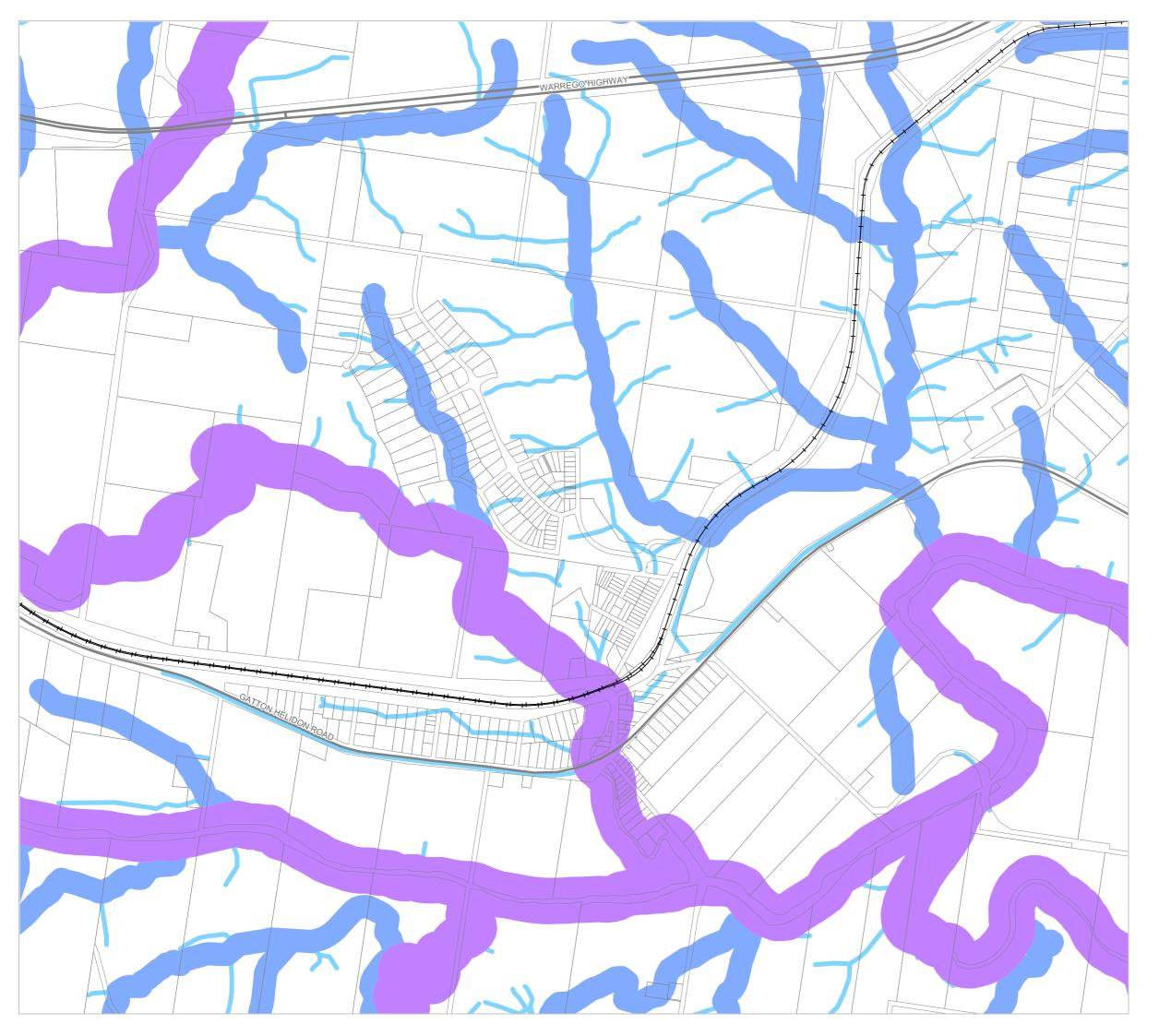
Approx Scale @ A3: 1:15,000 0.5

kilometres

Sheet Index



OM12A Waterways and water resource catchment overlay Helidon - 08







Water quality ecosystems

Refer to online or electronic mapping where layers overlap or labels obstruct the data on the map.

MAP INFORMATION

Based on or contains data sourced from the State Government which gives no warranty in relation to the data (including accuracy, reliability, completeness or suitability) and accepts no liability (including without limitation, liability in negligence) for any loss, damage or costs (including consequential damage) relating to any use of the data.

© Copyright Lockyer Valley Regional Council 2023

DATA SOURCES

Cadastral data weekly - whole of State Queensland, Rail network - Queensland, Baseline roads and tracks - Queensland: © State of Queensland (Department of Resources) 2023. Watercourse identification map - springs - Queensland, High ecological significance wetlands - Queensland, High ecological value waters - Queensland, Regulated vegetation defined watercourse - Queensland: © State of Queensland (Department of Environment and Science) 2023.

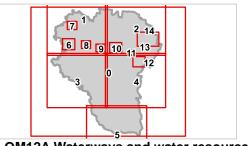
Gazettal Date: 00/00/0000

Geocentric Datum of Australia (GDA2020 / MGA zone 56)

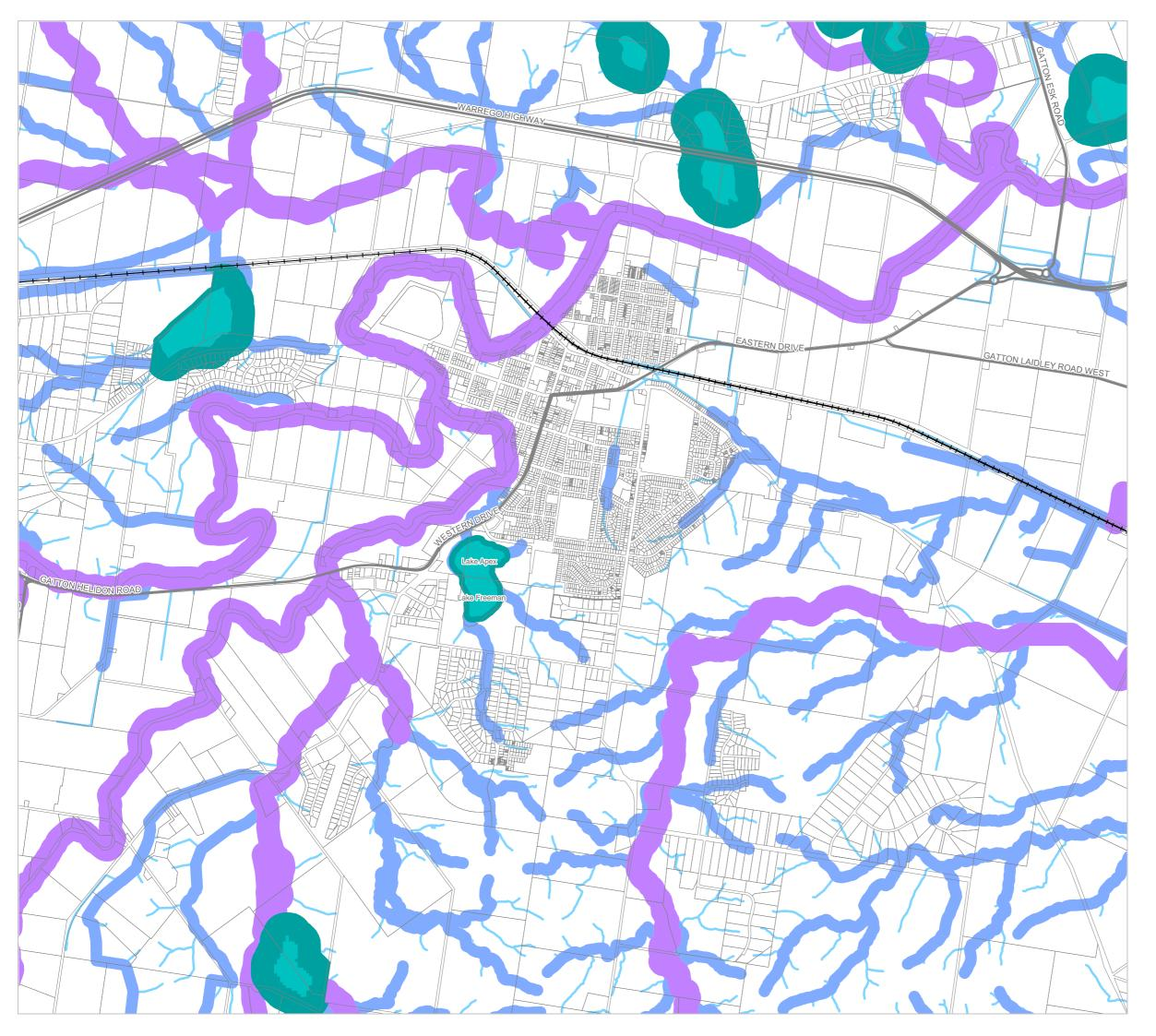


0.5

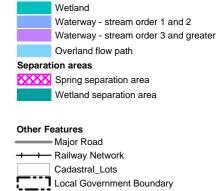
Sheet Index



OM12A Waterways and water resource catchment overlay Grantham - 09







Water quality ecosystems

NOTE

Refer to online or electronic mapping where layers overlap or labels obstruct the data on the map.

MAP INFORMATION

Based on or contains data sourced from the State Government which gives no warranty in relation to the data (including accuracy, reliability, completeness or suitability) and accepts no liability (including without limitation, liability in negligence) for any loss, damage or costs (including consequential damage) relating to any use of the data.

© Copyright Lockyer Valley Regional Council 2023

DATA SOURCES

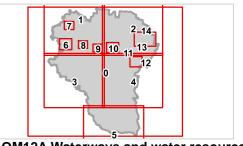
Cadastral data weekly - whole of State Queensland, Rail network - Queensland, Baseline roads and tracks - Queensland: © State of Queensland (Department of Resources) 2023. Watercourse identification map - springs - Queensland, High ecological significance wetlands - Queensland, High ecological value waters - Queensland, Regulated vegetation defined watercourse - Queensland: © State of Queensland (Department of Environment and Science) 2023.

Gazettal Date: 00/00/0000

Geocentric Datum of Australia (GDA2020 / MGA zone 56)

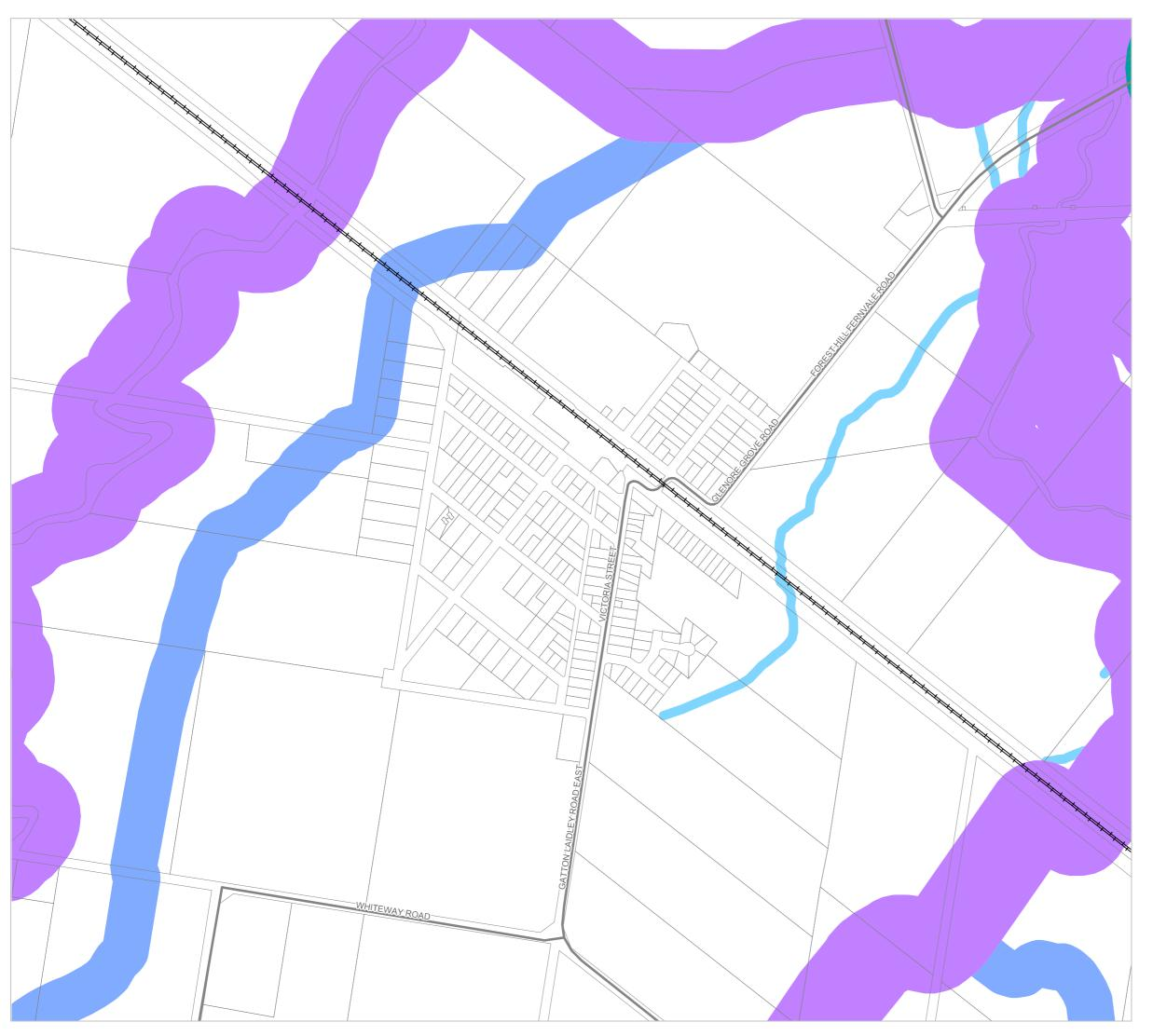
Date:19/6/2023 Approx Scale @ A3: 1:30,000

Sheet Index

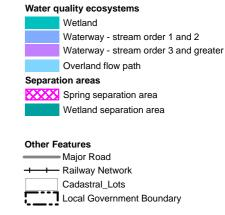


OM12A Waterways and water resource catchment overlay

Gatton - 10







Refer to online or electronic mapping where layers overlap or labels obstruct the data on the map.

MAP INFORMATION

Based on or contains data sourced from the State Government which gives no warranty in relation to the data (including accuracy, reliability, completeness or suitability) and accepts no liability (including without limitation, liability in negligence) for any loss, damage or costs (including consequential damage) relating to any use of the data.

© Copyright Lockyer Valley Regional Council 2023

DATA SOURCES

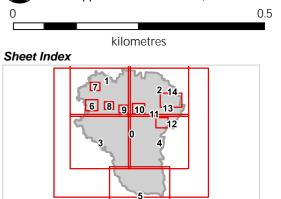
Cadastral data weekly - whole of State Queensland, Rail network - Queensland, Baseline roads and tracks - Queensland: © State of Queensland (Department of Resources) 2023. Watercourse identification map - springs - Queensland, High ecological significance wetlands - Queensland, High ecological value waters - Queensland, Regulated vegetation defined watercourse - Queensland: © State of Queensland (Department of Environment and Science) 2023.

Gazettal Date: 00/00/0000

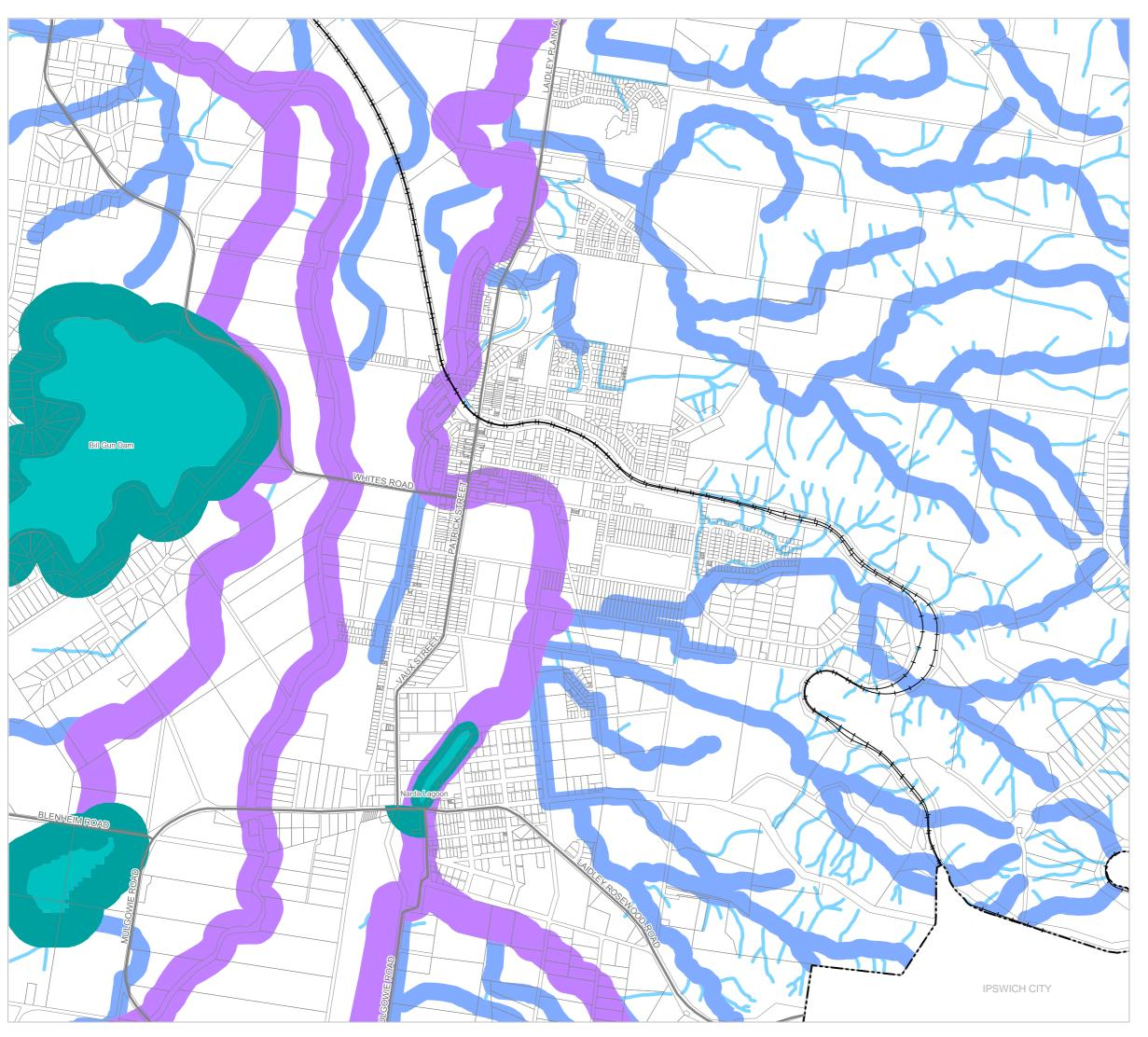
Geocentric Datum of Australia (GDA2020 / MGA zone 56)



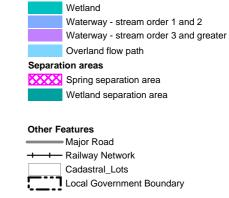
Date:19/6/2023 Approx Scale @ A3: 1:7,500



OM12A Waterways and water resource catchment overlay Forest Hill - 11







Water quality ecosystems

Refer to online or electronic mapping where layers overlap or labels obstruct the data on the map.

MAP INFORMATION

Based on or contains data sourced from the State Government which gives no warranty in relation to the data (including accuracy, reliability, completeness or suitability) and accepts no liability (including without limitation, liability in negligence) for any loss, damage or costs (including consequential damage) relating to any use of the data.

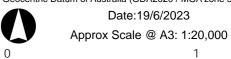
© Copyright Lockyer Valley Regional Council 2023

DATA SOURCES

Cadastral data weekly - whole of State Queensland, Rail network - Queensland, Baseline roads and tracks - Queensland: © State of Queensland (Department of Resources) 2023. Watercourse identification map - springs - Queensland, High ecological significance wetlands - Queensland, High ecological value waters - Queensland, Regulated vegetation defined watercourse - Queensland: © State of Queensland (Department of Environment and Science) 2023.

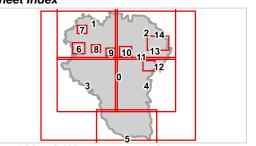
Gazettal Date: 00/00/0000

Geocentric Datum of Australia (GDA2020 / MGA zone 56)



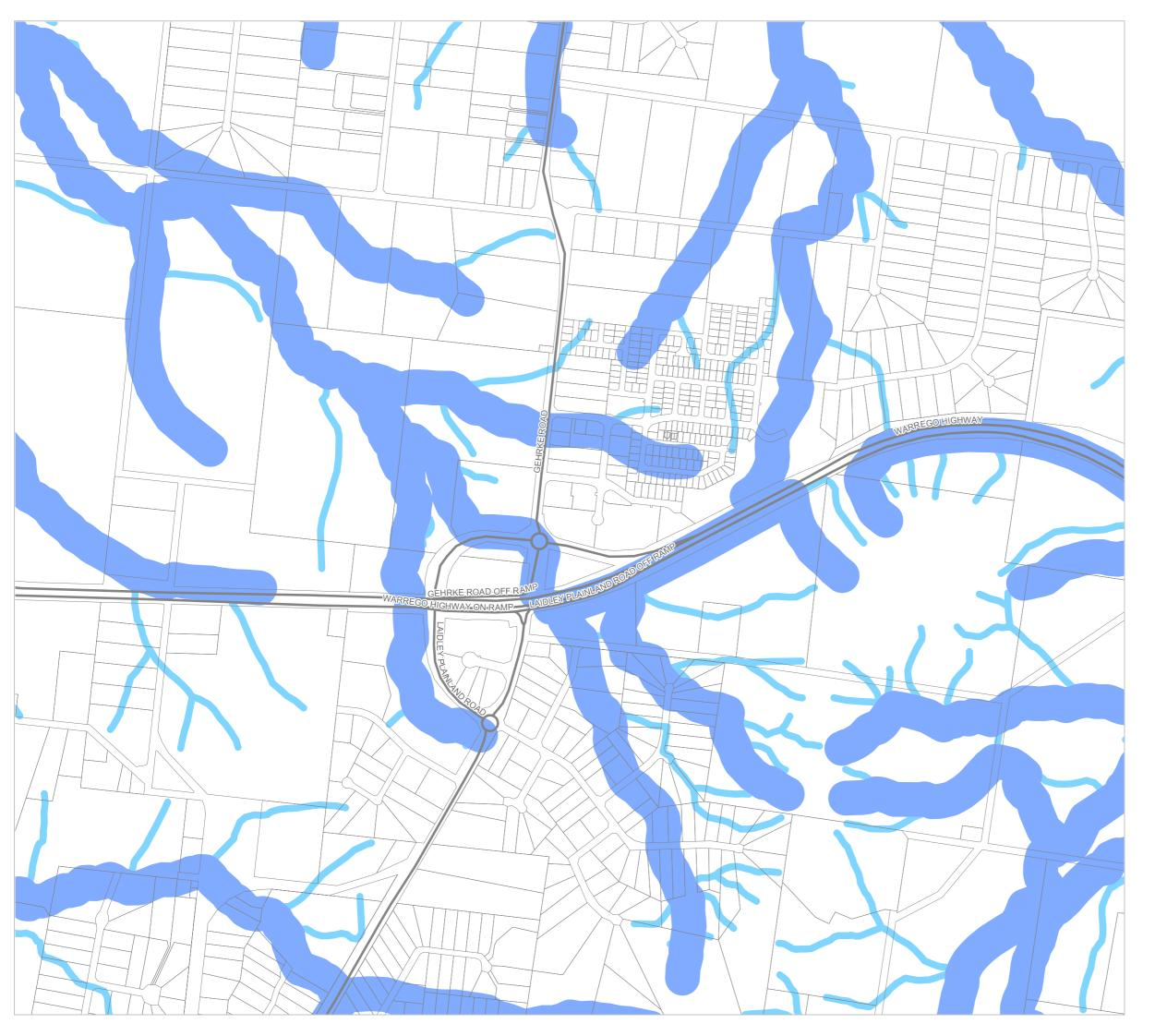


Sheet Index



OM12A Waterways and water resource catchment overlay

Laidlev - 12





Wetland Waterway - stream order 1 and 2 Waterway - stream order 3 and greater Overland flow path Separation areas Spring separation area Wetland separation area Other Features ---- Major Road + --- Railway Network Cadastral_Lots Local Government Boundary

Water quality ecosystems

Refer to online or electronic mapping where layers overlap or labels obstruct the data on the map.

MAP INFORMATION

Based on or contains data sourced from the State Government which gives no warranty in relation to the data (including accuracy, reliability, completeness or suitability) and accepts no liability (including without limitation, liability in negligence) for any loss, damage or costs (including consequential damage) relating to any use of the data.

© Copyright Lockyer Valley Regional Council 2023

DATA SOURCES

Cadastral data weekly - whole of State Queensland, Rail network - Queensland, Baseline roads and tracks - Queensland: © State of Queensland (Department of Resources) 2023. Watercourse identification map - springs - Queensland, High ecological significance wetlands - Queensland, High ecological value waters - Queensland, Regulated vegetation defined watercourse - Queensland: © State of Queensland (Department of Environment and Science) 2023.

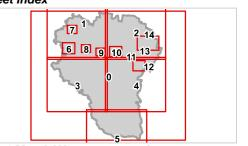
Gazettal Date: 00/00/0000

Geocentric Datum of Australia (GDA2020 / MGA zone 56)



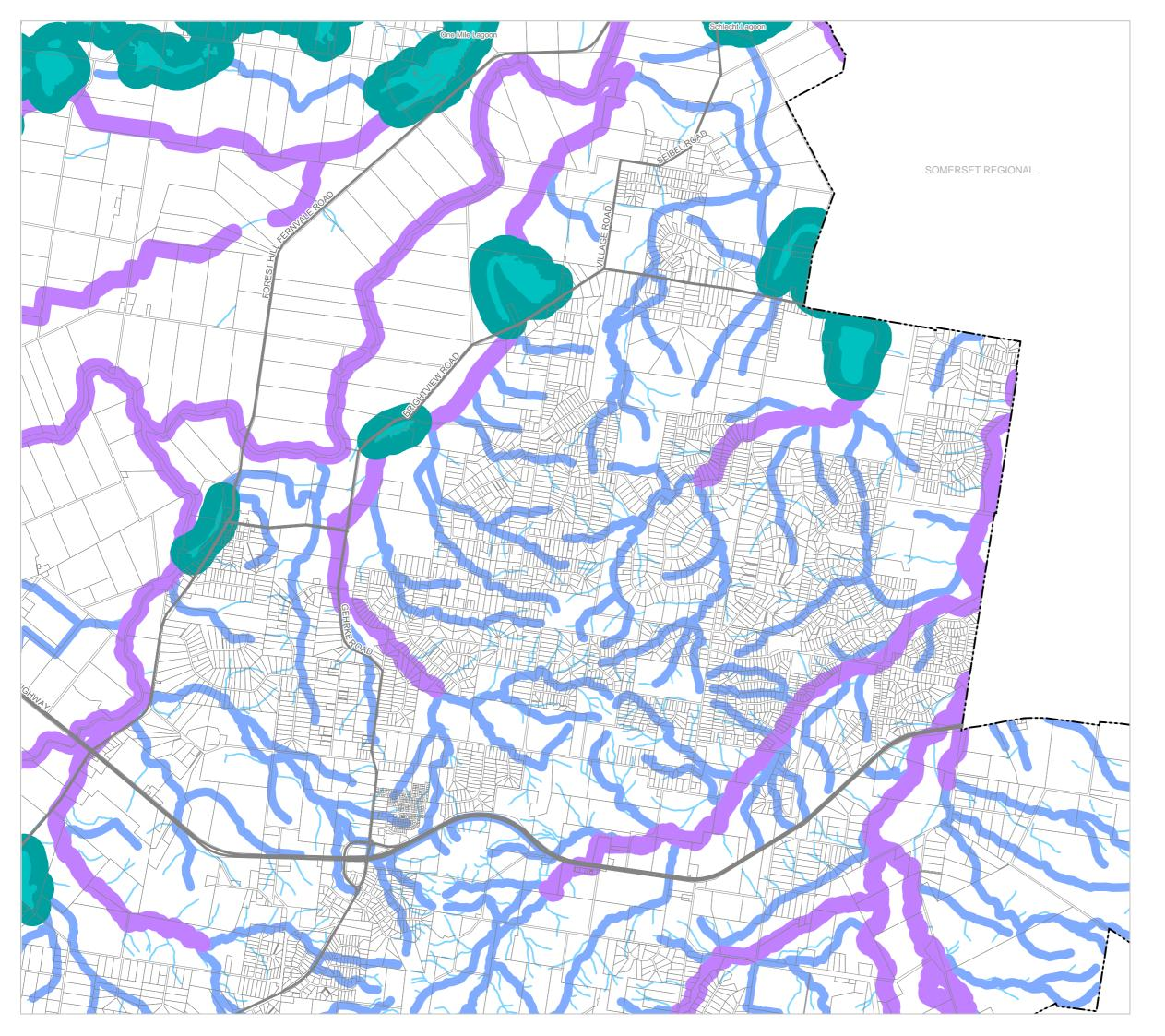
kilometres

Sheet Index

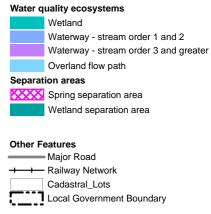


OM12A Waterways and water resource catchment overlay

Plainland - 13







NOTE

Refer to online or electronic mapping where layers overlap or labels obstruct the data on the map.

MAP INFORMATION

Based on or contains data sourced from the State Government which gives no warranty in relation to the data (including accuracy, reliability, completeness or suitability) and accepts no liability (including without limitation, liability in negligence) for any loss, damage or costs (including consequential damage) relating to any use of the data.

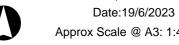
© Copyright Lockyer Valley Regional Council 2023

DATA SOURCES

Cadastral data weekly - whole of State Queensland, Rail network - Queensland, Baseline roads and tracks - Queensland: © State of Queensland (Department of Resources) 2023. Watercourse identification map - springs - Queensland, High ecological significance wetlands - Queensland, High ecological value waters - Queensland, Regulated vegetation defined watercourse - Queensland: © State of Queensland (Department of Environment and Science) 2023.

Gazettal Date: 00/00/0000

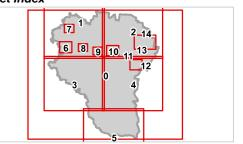
Geocentric Datum of Australia (GDA2020 / MGA zone 56)



Approx Scale @ A3: 1:40,000



Sheet Index



OM12A Waterways and water resource catchment overlay Regency Downs - 14